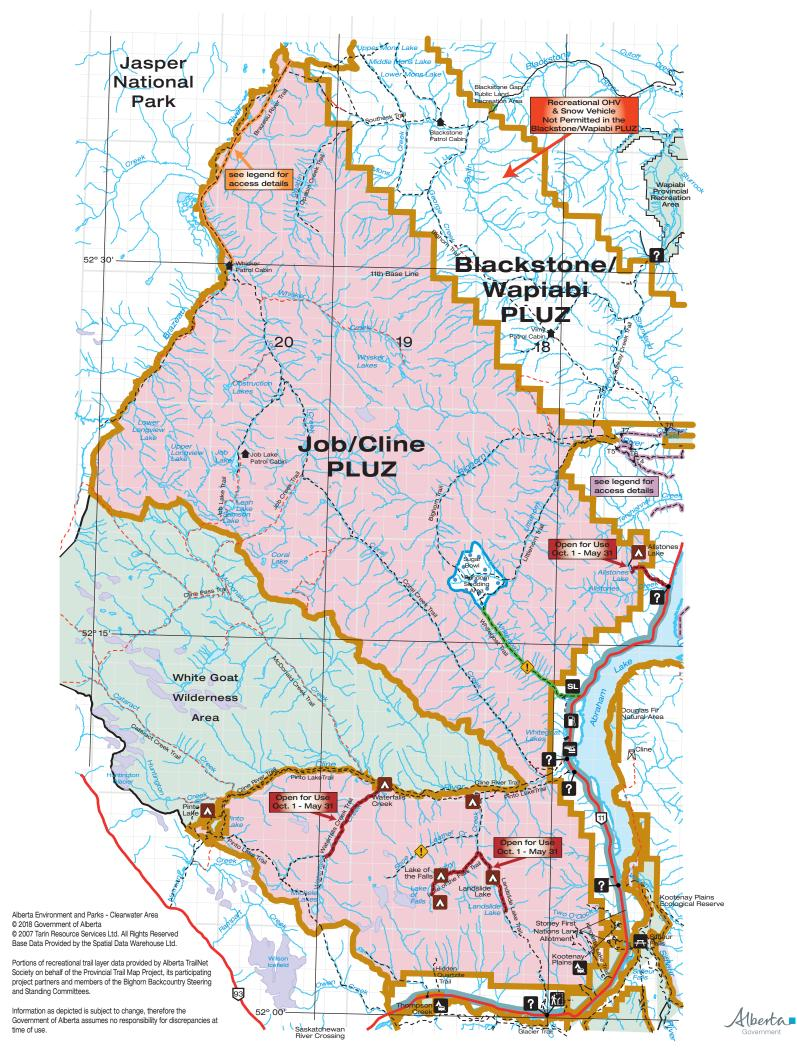
Job/Cline PLUZ

	Job/Cline PLUZ Provides non-motorized and equestrian use with some additional seasonal access trails for equestrian use. Provides motorized off-highway vehicle use on designated trails with seasonal access.	
Type of Use		occional access.
Boating (Motorized)	Not Permitted	
Camping (Primitive)	Permitted	No cutting of live green trees; garbage must be removed; no permanent camp structures to remain without authorization; limit your stay to maximum 14 days.
Helicopter Access	Permitted	No landing on, or within 200 metres (656 feet) of any lake without authorization.
Motorized Recreation Off-Highway Vehicle (OHVs)	Permitted	Allowed on designated trails within the timing restrictions (see map), unless otherwise posted.
Motorized Recreation (On-Highway Vehicles)	Not Permitted	
Recreational Equestrian Use	Permitted	Equine tethered at least 100 metres (328 feet) away from lakeshores. Timing restrictions on the following trails: Allstones Creek, Waterfalls Creek, Landslide Lake and Lake of the Falls (see map).
Wagon Use	Not Permitted	
Snow Vehicle Use	Permitted	Allowed on designated trails and random sledding areas, within the timing restrictions, (see map) unless otherwise posted.





Legend



Backcountry Toilets



Gasoline



Gate



Horse Drawn Wagon



Information Kiosk



Interpretive Trail Pedestrian



Lookout Tower



Patrol Cabin



Sanitary Landfill Site

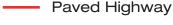


STARS° Medical Evacuation Site



Travel at Your Own Risk





Gravel Road, 2 lane

Gravel Road, one lane



Ecological Reserves, Wilderness Areas, Natural Areas, Provincial Recreation Areas, Wildland Parks



Lakes and Rivers







Wildlife Corridor - See current hunting regulations for details. PLUZ access regulations apply.

Environment and Parks Sites

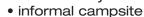
- Off-highway Vehicle, Snow Vehicle or Equestrian Access May Be Permitted.



Backcountry Campsite backcountry toilet and/or



Parking/ Staging





Public Land Recreation Area

• rustic facilities (vary between locations)

Alberta Parks Sites

(Off-highway Vehicle, Snow Vehicle or Equestrian Access Not Permitted Unless Otherwise Posted)



Campground



Day Use Area

D1 to D17 DA to DI H1 to H10 CC1 to CC9 T1 to T9

Points on the map blowouts that correspond to signs located at trail intersections.



Trail Classification

Bighorn Backcountry Public Land Use Zones Boundary Major trails (only non-motorized use is permitted, unless otherwise posted). (Major trails in the blowout maps are represented with a white dotted line.) Minor trails and seismic lines (only non-motorized use permitted, unless otherwise posted). Trails with timing restrictions for off-highway and snow vehicles. Year-round use for all non-motorized users is permitted, unless otherwise posted. Open for off-highway vehicle use July 1 - February 1. Open for snow vehicle use July 1 - April 30. Trails with timing restrictions for off-highway and snow vehicles. Year-round use for all non-motorized users is permitted, unless otherwise posted. Open for off-highway vehicle use December 1 - February 1. Open for snow vehicle use December 1 - April 30. Trails with timing restrictions for equestrian users. All other non-motorized users permitted year-round, unless otherwise posted. Off-highway and snow vehicles not permitted on these trails. Trails that are open year-round for motorized off-highway vehicles, snow vehicles and non-motorized users, unless otherwise posted. Random sledding area. Areas allowing snow vehicle use anywhere within the designated area during specific time periods. Off-highway vehicles not permitted in these areas except on designated trails. Year-round use for non-motorized users permitted, unless otherwise posted. Trails that have been temporarily closed to motorized usage due to severe erosion or washout. These will remain closed until maintenance can be performed or new routes approved/created. Trails with timing restrictions for off-highway and snow vehicles. Year-round use for all ----non-motorized users is permitted, unless otherwise posted. Open for off-highway vehicle and snow vehicle use July 1 - April 30. On-highway vehicle access is permitted on existing clearings/trails up to 75 metres (246 feet) beyond Highway 11 and Highway 734 (Forestry Trunk Road) Right-of-Way unless otherwise posted.

